


Up, Up and Away!







Aim

- I can understand a journey line.
- I can understand what an 'aerial view' shows.

Success Criteria

- I can explain what a journey line is and describe how features may change throughout a journey.
- I can create a journey line for where I live in the UK.
- I can tell my partner what aerial view means.
- I can observe aerial view photographs and describe 3 things I can see.




Key Words



aerial view



bird's eye view



journey line

... k.



distance



travel



transport



landmarks



Where am I?



What country, capital city or sea am I describing?

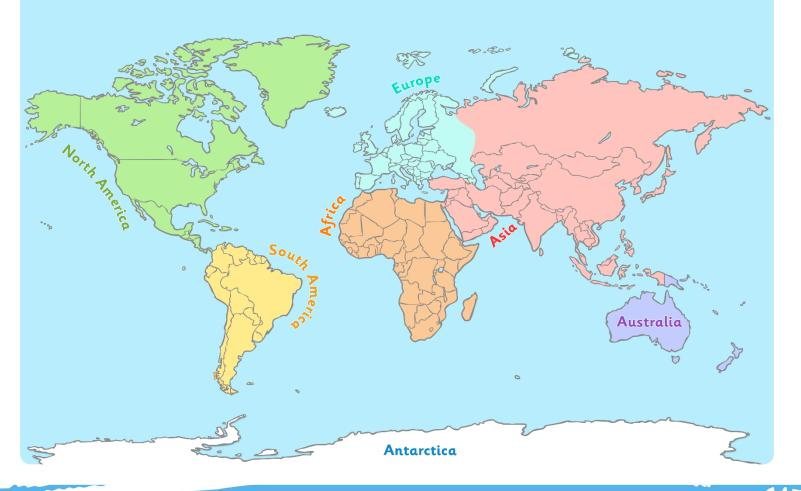




Our World



What continent is the UK in?










Map of the UK

... K.



National Flags






England



Scotland



Wales




· · · · ·

Northern Ireland



National Symbols





lion

England



thistle

Scotland



dragon

Wales



shamrock

Northern Ireland



Fabulous Facts: The UK




Thinking about the United Kingdom make a 'mini- fact book', writing 2 or 3 key facts about the 4 countries.





Up, Up and Away!





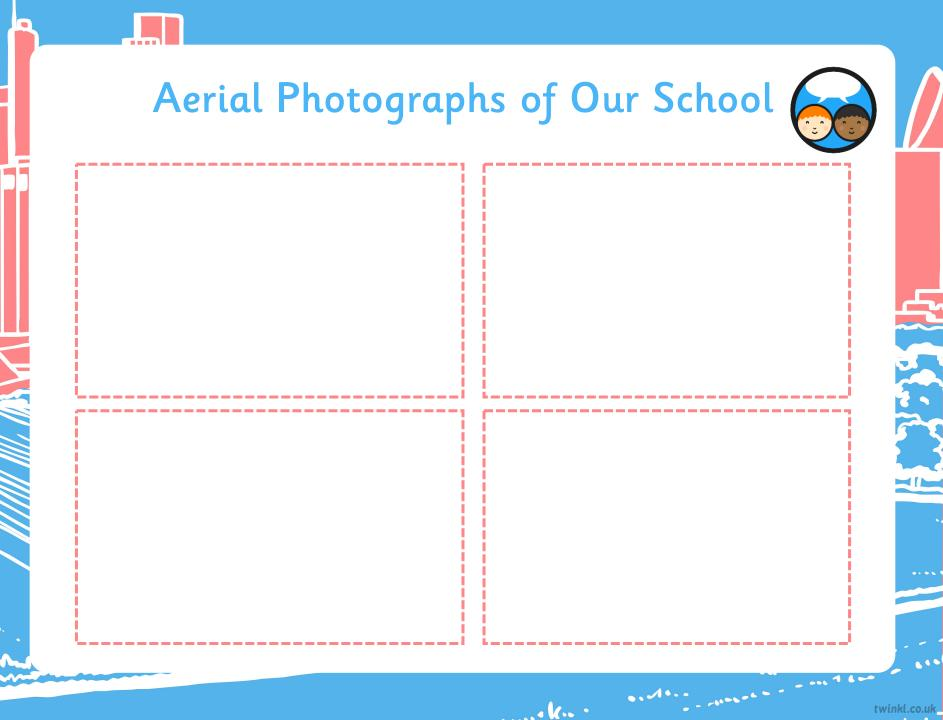
twinkl.co.uk_



Aerial View/Bird's Eye View Whole Class



Photo courtesy of [Duncan] (@flickr.com) - granted under creative commons licence - attribution

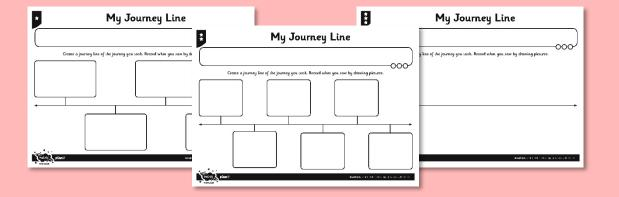




Journey Lines



Use your Activity Sheet to record the landmarks and features that you would see on our journey!





Back with a Bump!



Look at your partner's Journey Line.
How many landmarks or features have they included?





Aim



- I can understand a journey line.
- I can understand what an 'aerial view' shows.

Success Criteria

- I can explain what a journey line is and describe how features may change throughout a journey.
- I can create a journey line for where I live in the UK.
- I can tell my partner what aerial view means.
- I can observe aerial view photographs and describe 3 things I can see.

