

Welcome to the UK!





· · · · ·

twinkl.co.uk



Aim

- I can name the countries of the UK.
- I can locate the UK using a map.

Success Criteria

- I can tell my partner the names of the four countries of the UK.
- I can begin to tell my partner the names of the main seas around the UK.
- I can use my map skills to locate (find) the four countries of the UK and name their capital cities.
- I can understand that the UK is an island.



Key Words



The United Kingdom



England



Scotland



Wales



Northern Ireland



island



Europe



seas and oceans



country



continent



capital city

... K.



equator

•....




Where does it belong?



What features would we find in a 'town'?

In the country?

Sort the pictures into town and country settings.






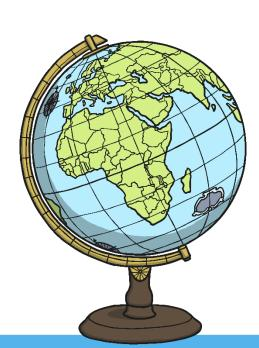




Welcome to the UK Where do you live?







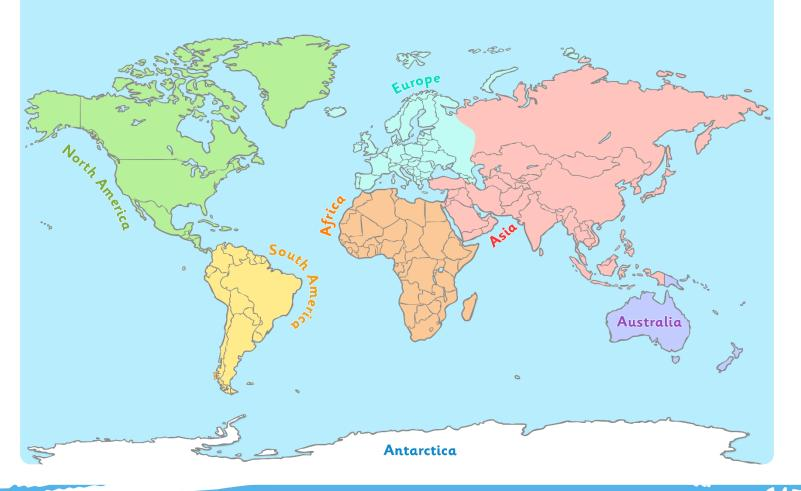




Our World



What continent is the UK in?










Map of the UK

... K.



National Flags






England



Scotland



Wales




· · · · ·

Northern Ireland



National Symbols





lion

England



thistle

Scotland



dragon

Wales



shamrock

Northern Ireland



Country Challenge



England	Scotland	Wales	Northern Ireland

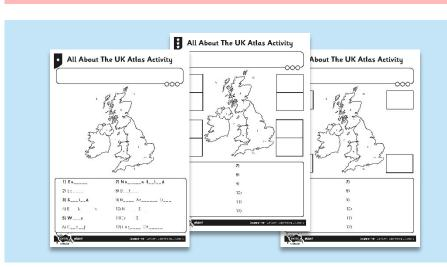


Amazing Atlases!




Use an atlas to label your map of the UK with:

- country names
- capital cities
- seas



Challenge:

Can you draw the national flags on your map for each country?





What do you think?



How are the countries of the UK different from each other?



How might they be **similar** to each other?



Aim



- I can name the countries of the UK.
- I can locate the UK using a map.

Success Criteria

- I can tell my partner the names of the four countries of the UK.
- I can begin to tell my partner the names of the main seas around the UK.
- I can use my map skills to locate (find) the four countries of the UK and name their capital cities.
- I can understand that the UK is an island.

